INTERTIDAL BARNACLE COMMUNITY OF KETAPANG AND GILIMANUK PORTS THAT SEPARATED BY THE INDONESIAN THROUGHFLOW OF BALI STRAIT

SULISTIONO SULISTIONO¹, DIAH ETIKA MAHARATIH SETIARINA², ROMANUS EDY PRABOWO³

¹Fish Processing Technology Study Program, Faculty of Agriculture, Universitas PGRI Banyuwangi ²Biology Study Program, Faculty of Mathematics and Natural Sciences, Universitas PGRI Banyuwangi ³Biology Study Program, Faculty of Biology, Universitas Jenderal Soedirman

ABSTRACT

Indonesian Throughflow (ITF) flows from the Pacific Ocean through the western route of Makassar Strait and exit directly to the Indian Ocean through Lombok Strait and Bali Strait or flows eastward through the Banda Sea. Bali Strait separates the Ketapang Ferry Port of Banyuwangi on the Jawa side and Gilimanuk Ferry Port of Bali. Ferries connect Jawa and Bali through those ports as the primary mean of transportation. Ship hull and ballast water of those ships act as a proxy for barnacle distribution in their larval stage from one harbor to another so that it could influence the barnacle community of those two ports. The environmental condition of each seaport defines the barnacle community based on the adaptation ability of barnacle. The purpose of this research was to determine the intertidal barnacle diversity on both Ketapang and Gilimanuk seaports and to compare the barnacle community between Ketapang and Gilimanuk seaports. This study was a survey, and simple random sampling technique was used to collect samples. Sample collection was conducted from July to August 2017, and the sample observation and identification were performed at the Faculty of Agriculture Laboratory at Banyuwangi PGRI University. The diversity indexes including Shannon, Brillouin, Simpson, and Evenness were calculated to determine the intertidal barnacle diversity of Ketapang and Gilimanuk seaports were low, at the level of 0.89, 0.89, 0.41 and 0.27 at Ketapang Ferry Port based on Shannon, Brillouin, Simpson, and Evenness accordingly. The two ports were having a medium similarity of intertidal barnacle community indicated by the Bray-Curtis similarity coefficient analysis score of 0.58.

KEY WORDS: Balanidae, Chthamalidae, Tetraclitidae, Bali Strait, ITF

Corresponding author: SULISTIONO SULISTIONO | email: stio.yono@gmail.com

Submitted: 19-10-2017 | Accepted: 08-11-2017

INTRODUCTION

Intertidal barnacles are benthic organisms, commonly found attached to various hard substrates in the intertidal zone. Barnacles belong to subphylum Crustacea, infraclass Cirripedia, and superorder Thoracica (Martin & Davis, 2001). Barnacles are meroplankton, live planktonic life during larval stage and become benthic during the adult period (Chan & Williams, 2004). Throughout their larval stage, planktonic barnacles drift in ocean current expanding their geographic dispersal (Rennema, 2007). Indonesian Throughflow (ITF) is a primary ocean current contributing to the distribution of marine organism larvae in the Indonesian archipelago.

ITF is water movement from Pacific to the Indian Ocean through Indonesian seas, and the only connection between ocean basins in equatorial region (Tillinger & Gordon, 2009). ITF enters Indonesian waters through several pathways, i.e., Makassar Strait, Mollucas, Halmahera, and the South China Sea then exits through Timor passage, Savu Sea, and Lombok Strait (Gordon, 2005). According to Fieux et al. (1994) ITF also exits the Indian Ocean through several passages along the Sunda from northwest to southeast passing Malacca, Sunda, and Bali straits whose water depth is less than 70 meters. The range of surface currents of Bali Strait is measured 0.19-1.47 m/sec (Setiady et al., 2003), therefore besides its function as a dispersal means for the marine organisms, the current also serves as a barrier for aquatic organism distribution between Java and Bali Islands.

Ports of Ketapang in Banyuwangi and Gilimanuk in Bali are two ports separated by Bali Strait. Both ports are interconnected with the traffic of ferry crossings. Ballast water from those ferries may carry barnacle larvae from Ketapang to Gilimanuk port or vice versa, therefore affecting the composition of barnacle community in both ports. According to Gollasch (2002), apart from ballast water, other sources supplying barnacle larvae in ports are tank sediment and hull fouling. Among those three sources of barnacle larvae, the most significant contribution to invasive species introduction is fouling organisms that reach 59%, while tank sediment is about 25%, and ballast water of 16%. On previous observations, it is acknowledged that ferries crossing between Ketapang and Gilimanuk ports decrease or increase their ballast water accordingly to loading condition. Ballast water will be raised if the ship leans to one side and will be reduced if its volume is considered too excessive, and the adjustment of ballast water may be performed at any time necessary.

The comparison of intertidal barnacle communities in Ketapang and Gilimanuk port has not been reported previously. Thus, it will be very intriguing to observe them along with ITF as a barrier, and ferry traffic as a means for crossing the barrier. Study on intertidal barnacles in Indonesian ports is relatively limited, for example (Prabowo & Yamaguchi, 2005) who discover the new mangrove barnacle species near Pototano port of Sumbawa. Prabowo (2010) reports the introduction of invasive species native to Taiwan in Teluk Bayur port of Padang. Wijayanti *et al.* (2010), Prabowo *et al.* (2011), and Mudzni *et al.* (2015) measure the intertidal barnacle diversity in various ports located in Sumatera Island.

Barnacle community can be assessed by measuring the values of diversity, evenness, and dominance of a particular species in a community. The communities can be compared with each other by measuring their similarity level (difference or distance) between their constituting components as a coefficient for either binary (presence-absence) or nominal data. Bray-Curtis is a coefficient value commonly used for measuring similarity level between communities based on either binary or nominal data of abundance (Magurran, 2004).

This study aimed to determine the diversity of intertidal barnacles in Ketapang and Gilimanuk Port, as well as to observe the level of dissimilarity between intertidal barnacle communities from those two ports which are separated by Bali Strait and ITF, yet interconnected by the shipping channel of ferry crossings.

METHODS

This research was carried out by survey method and simple random sampling technique. The sampling procedure was done by searching for a hard substrate such as seaport piers or barnacle-fouled rocks. A 25 x 25 cm² square plot was used for measuring its density (Chan & Williams, 2004; Chan *et al.*, 2007). Barnacles were collected from the substrate using a cutter or scrapper then kept on a jar containing 96% ethanol. Ethanol was renewed every 24 hours for three days to discharge water from the barnacle body tissue. The barnacle samples were gathered from Ketapang Port of Banyuwangi (S 08° 13.591' E 1140 22.361') and Gilimanuk Port of Bali (S 08° 09.708 E 1140 26.178') in July–Agustus 2017 (Figure 1).

Species identification of barnacle is based on (Darwin, 1851; Darwin, 1854; Chan, 2006; Hagner & Vezo, 2006; Chan *et al.*, 2009; da Silva *et al.*, 2009; Wares *et al.*, 2009; Yamaguchi *et al.*, 2009; Shahdadi & Sari, 2010; Wijayanti *et al.*, 2010; Prabowo *et al.*, 2011; Reis *et al.*, 2011; Tsang *et al.*, 2012; Shahdadi *et al.*, 2014).

Biodiversity analysis was performed with Shannon's, (H') and Brillouin's diversity indices, Simpson's dominance index (D), and Pielou's evenness index (E). Comparison between barnacle communities of Ketapang and Gilimanuk ports was measured with Bray-Curtis coefficient (B) and similarity index (1-B). The analysis was carried out using Past3 software (Hammer *et al.*, 2001). The formulas used for calculating the values of indices mentioned above and coefficient according to (Magurran, 2004) are as follows:

$$H' = \sum_{i=1}^{s} \left(\frac{ni}{N} \ln \frac{ni}{N} \right)$$

H' = Shannon diversity index

- S = Numbers of barnacle species
- N = Total individuals of barnacles
- ni = Total individuals of the ith species

$$D = \sum_{i=1}^{J} \frac{(ni(ni-1))}{(N(N-1))}$$

Is = 1 - D

D = Simpson dominance index

ni = Total individuals of the ith species

- N = Total individuals
- Is = Simpson evenness index

$$E = \frac{H'}{Hmax} = \frac{H'}{\ln S}$$

- E = Pielou similarity index
- H = Shannon diversity index
- S = Total taxon (species) in a sample

$$\mathbf{B} = \frac{\sum_{i=1}^{n} |Xij - Xik|}{\sum_{i=1}^{n} (Xij + Xik)}$$

B = Bray-Curtis coefficient

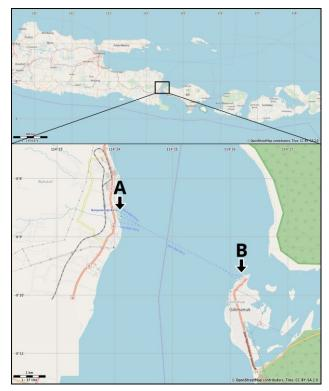


Figure 1. Sampling localities, Ketapang Ferry Port (A) and Gilimanuk Ferry Port (B)

RESULTS AND DISCUSSION

Bali Strait is shallow on the northern side's region and steep on the southern side (Berlianty & Yanagi, 2011). It is located between Java and Bali and connected to the Java Sea through a narrow northern inlet of width about 2 km, then broadens southward about 5 km in a trumpet shape toward the outlet to the Indian Ocean. The northern part is characterized by a strong tidal current (Syamsudin *et al.*, 2017).

Ketapang Port is a dock complex surrounded by wave-breaker rocks with a sandy substrate. On its border, the depth of water during the lowest tide is approximately 2 meter. Therefore, the harbor pier stays submerged despite low water level. Ketapang Port consists of four docks, i.e., Marine Base (MB)1, MB2, MB3, and Dermaga Ponton. During research, barnacles were only observed in Dermaga Ponton.

Gilimanuk Port is a dock complex surrounded by a concrete structure with relatively a broad small steep sandy substrate. A relatively broad backshore is dry during high tide, therefore during low tide, the shore becomes broader. The condition of sampling sites in Ketapang dan Gilimanuk is illustrated in Figure 2.

identification based on morphological The characters showed that barnacle community in both ports consisted of 10 species in total (Figure 3 and 4). In Ketapang Port, they reached nine species whereas, in Gilimanuk Port, they were eight species. The seven same barnacle species were found in both ports. Two species were found only in Ketapang Port, i.e., *Microeuraphia* withersii and Nesochthamalus while species. intertextus. one Amphibalanus zhujiangensis, was found only in Gilimanuk Port. The presence of Amphibalanus zhujiangensis in the shoreline of Bali Strait was a new record.

The most abundant barnacle species was *Chthamalus malayensis* reaching 2,760 individuals/m² in Ketapang Port and 1,390 individuals/m² in Gilimanuk Port. Species with the lowest abundance was *Striatobalanus amaryllis* and *Lepas anatifera*, consisted only of one individual in each port (Figure 3). *Chthamalus malayensis* is an intertidal barnacle capable of living up to the supralittoral zone where such region is only submerged at the highest tide which occurs during full and new moon (Webber &

Thurman, 1991; Prabowo, 2010). The species was rather common to find in Ketapang Port than in Gilimanuk Port. It may have been caused by the condition of Ketapang port which was dominated by a hard substrate such as rocks in the intertidal zone. In contrast, Gilimanuk Port that was dominated by an even and broad sandy substrate might have created a suspension of sand in seawater when waves crashed. This situation most likely prevented barnacle larvae from attaching to rocks. The comparison between *Chthamalus malayensis* population from both study sites is presented in Figure 5 and Figure 6.

The second most abundant species was *Microeuraphia withersii* which only lived in Ketapang Port. This species mostly inhabited the upper level of the intertidal zone, but only under the dock with no direct sunlight exposure (Figure 7). In contrast, *Chthamalus malayensis* occupied all highest tide levels including regions with direct sunlight exposure. These results were similar to the finding by Prabowo *et al.*, (2011) who reported that *Microeuraphia withersii* found in Mentawai Port lived in shaded piers without direct sunlight exposure.



Figure 2. Sampling sites at Ketapang Ferry Port (left) and Gilimanuk Ferry Port (right)

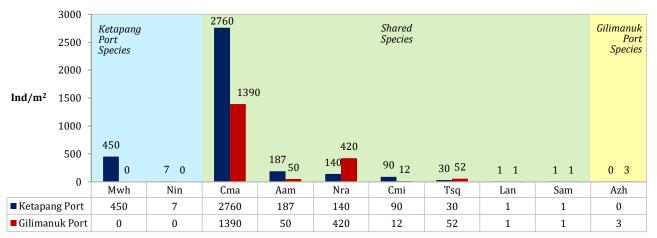


Figure 3. The number of individuals of each intertidal barnacle species found at Ketapang Ferry Port and Gilimanuk Fery Port. (*Mwh: Microeuraphia withersii, Nin: Nesochthamalus intertextus, Cma: Chthamalus malayensis, Aam: Amphibalanus amphitrite, Nra: Newmanella radiata, Cmi: Capitulum mitella, Tsq: Tetraclita squamosa, Lan: Lepas anatifera, Sam: Striatobalanus amaryllis, Azh: Amphibalanus zhujiangensis.*)



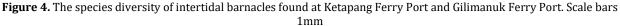




Figure 5. Chthamalus malayensis at Ketapang Ferry Port



Figure 6. Chthamalus malayensis at Gilimanuk Ferry Port

Figure 7. Microeuraphia withersii at Ketapang Ferry Port

es were *Lepas* low species diversity, i.e., 0.89 for both indices (9 species from 3.666 individuals), with Pielou's evenness index of 0.27. This evenness value indicated that the number of individuals of each barnacle species within a community of Ketapang Port was unequal. There were particular species dominated, i.e., *Chthamalus malayensis* and *Microeuraphia withersii* (Figure 3). This finding was supported by relatively high Simpson's dominance index (D) of 0.59. Intertidal barnacle diversity in Gilimanuk Port was

Intertidal barnacle diversity in Gilimanuk Port was also considered low, with the values of Shannon's and Brillouin's indices 0.81 and 0.80, respectively, (8 species from 1.926 individuals). Similarly, Pielou's index of 0.28 showed the unevenness of individuals species constituting the barnacle community in Gilimanuk Port. This finding coincided with Simpson's

The lowest abundance species were *Lepas* anatifera and Striatobalanus amaryllis, with only one individual in each port. It was possibly because both species commonly live outside the intertidal zone. *Lepas anatifera* is a pelagic barnacle that lives attaching to various floating objects in sea water. On this study, *Lepas anatifera* were mostly observed attaching to ferry hull on the ports of Ketapang-Gilimanuk ship channel. Meanwhile, *Striatobalanus amaryllis* is a barnacle commonly found living in the subtidal zone which is sometimes found beyond the upper level of the subtidal zone.

Intertidal barnacle communities in Ketapang and Gilimanuk ports were shown in Tabel 1. Based on Shannon dan Brillouin indices, the community of intertidal barnacles in Ketapang port had relatively



dominance index of 0.57, indicating that one or more species in the community, Chthamalus malayensis and Newmanella radiata, had a total individual of much higher than other species (Figure 3).

The comparison between barnacle communities of Ketapang and Gilimanuk ports based on Bray-Curtis similarity index of 0.58 indicated that the species which made up the barnacle communities in both ports were relatively similar at a level of 58%, both in the number of species and the number of individuals of each species. Seven out of ten barnacle species found in both ports were Chthamalus malayensis, Amphibalanus amphitrite, Newmanella radiata, Capitulum mitella, Tetraclita squamosa, Striatobalanus amaryllis, and Lepas anatifera (Figure 3).

Despite no previous record on barnacle community in the study sites, the similarity level of barnacle community between both ports is likely caused by the traffic from ferry crossings which indirectly becomes a link of barnacle larval

distribution through ballast water. When ballast water is filled on the origin port and is discarded on the destination port, it gives barnacle larvae a chance to live in the destination port. A similar scenario will happen when adult individuals adhering to the ship hull and sediment tank release the larvae (Gollasch, 2002). Ships play a role in barnacle translocation, for examples, there is broader dispersal area of invasive species Austrominius modestus in Europe, where regions of the highest abundance are located on artificial marine structures related to ships (Gallagher et al., 2015). The introduction of Chthamalaus proteus from Atlantic to Hawaiian coastline (Southward et al., 1998). Introduction of several alien species to Osaka Bay (Otani et al., 2007), and Megabalanus coccopoma to Japan (Yamaguchi et al., 2009). Presence of invasive species native to Taiwan, Striatobalanus taiwanensis, in Teluk Bayur Padang port (Prabowo, 2010), and the introduction of several barnacle species in Port of Recife Pernambuco (Farrapeira et al., 2007).

	Ketapang	Lower	Upper	Gilimanuk	Lower	Upper
	Ferry Port	Margin	Margin	Ferry Port	Margin	Margin
Number of species (S)	9			8		
Number of individuals	3,666			1,929		
Shannon (H)	0.89	0.86	0.93	0.81	0.77	0.85
Brillouin	0.89	0.85	0.92	0.80	0.76	0.84
Dominance (D) (0-1)	0.59	0.57	0.61	0.57	0.55	0.59
Simpson (1-D) (0-1)	0.41	0.39	0.43	0.43	0.41	0.45
Evenness (e^H/S) (0-1)	0.27	0.26	0.31	0.28	0.27	0.37

Table2. Bray-Curtis coefficient (B) of intertidal barnacles found at Ketapang and Gilimanuk Ferry Ports

No	Succion	Number of indi	V:: V:I.	V:: . V:I-		
	Species	Ketapang Ferry Port	Gilimanuk Ferry Port	Xij-Xik	Xij+Xik	В
1	Chthamalus malayensis	2,760	1,390	1,370	4,150	
2	Microeuraphia withersii	450	0	450	450	
3	Amphibalanus amphitrite	187	50	137	237	
4	Newmanella radiata	140	420	280	560	
5	Capitulum mitella	90	12	78	102	
6	Tetraclita squamosa	30	52	22	82	
7	Nesochthamalus intertextus	7	0	7	7	
8	Lepas anatifera	1	1	0	2	
9	Striatobalanus amaryllis	1	1	0	2	
10	Amphibalanus zhujiangensis	0	3	3	3	
	TOTAL	3,666	1,929	2,347	5,595	0.42

The similarity of barnacle communities indicates that ITF barrier in Bali Strait is crossable by means of attaching to the ferry that crosses between Ketapang and Gilimanuk ports. In addition, the water condition of Ketapang dan Gilimanuk ports was relatively similar. Water salinity reached 33 ppt, and the water temperature was 26°C in Ketapang port and 27°C in Gilimanuk port.

The oceanographic condition in Bali Strait is influenced by Western and Eastern Wind Seasons. During Western Wind Season, water masses from the Indian Ocean move eastward, and some enter Bali Strait indicated by an increase in salinity and temperature in Bali Strait. The water movement carries zooplankton from the southern side of Bali Strait to the northern side (Khasanah et al., 2013). In

that condition, according to (Berlianty & Yanagi, 2011), currents move from north to south during the lowest tide. The temperature of Bali Strait waters on the second seasonal transition (November-January) is lower than that during Western Wind Season (February–April). A high abundance of phytoplankton follows this low temperature that may be caused by the second seasonal transition which occurs after Eastern Wind Season with similar water condition. Oxygen level on the water surface during the second seasonal transition is higher than that during Western Wind Season because, through photosynthesis, phytoplankton produces oxygen (Khasanah et al., 2013). The relatively similar environmental condition causes no limiting factor for barnacle larvae to survive if they happen to move between two ports through ballast water. Prabowo *et al.*, (2011) state that the species composition of barnacle community between adjacent regions of several coasts in Sumatera Island tends to be similar due to their similar biodiversity history.

CONCLUSION

The Intertidal barnacle species richness was ten species, with similarity level of 0.58, based on Bray-Curtis similarity index. ITF in Bali Strait showed no limit to the barnacle larvae dispersal between the eastern end of Java and the western end of Bali Islands, which was strongly presumed due to the routine traffic of ferry crossings between Ketapang-Gilimanuk ports.

ACKNOWLEDGMENTS

This research was funded by Direktorat Riset dan Pengabdian Kepada Masyarakat, Direktorat Jenderal Penguatan Riset dan Pengembangan, Kementerian Riset, Teknologi, dan Pendidikan Tinggi under the research scheme for Penelitian Dosen Pemula (PDP) Budget Year of 2017 with the contract number of 318/Ka.LPPM/E.2/UNIBA2017.

REFERENCES

- Berlianty D, Yanagi T. 2011. Tide And Tidal Current In The Bali Strait, Indonesia. Mar. Res. Indones. 36:25–36. doi:10.14203/ MRI.V3612.39.
- Chan BKK. 2006. Ecology and Biodiversity of Rocky Intertidal Barnacles Along a Latitudinal Gradient; Japan, Taiwan and Hong Kong. Nagisa World Congr. 8:1–10.
- Chan BKK, Prabowo RE, Lee K-S. 2009. Crustacean Fauna of Taiwan: Barnacles, Volume I – Cirripedia: Thoracica Excluding the Pyrgomatidae and Acastinae. Chan T-Y, editor. National Taiwan Ocean University.
- Chan BKK, Tsang LM, Chu KH. 2007. Morphological and genetic differentiation of the acorn barnacle Tetraclita squamosa (Crustacea, Cirripedia) in East Asia and description of a new species of Tetraclita. Zool. Scr. 36:79–91.
- Chan BKK, Williams GA. 2004. Population dynamics of the acorn barnacles, Tetraclita squamosa and Tetraclita japonica (Cirripedia: Balanomorpha), in Hong Kong. Mar. Biol. 146:149– 160. doi:10.1007/s00227-004-1426-3.
- Darwin C. 1851. A Monograph of the Sub-class Cirripedia, with Figures of All Species. The Lepadidae; or, Pedunculated Cirripedes. London: Ray Society.
- Darwin C. 1854. A monograph on the subclass Cirripedia, with figures of all the species. The Balanidae, (or sessile cirripedes); the Verrucidae, etc. London: Ray Society.
- Farrapeira CMR, Melo AV de OM de, Barbosa DF, Silva KME da. 2007. Ship hull fouling in the port of Recife, Pernambuco. Brazilian J. Oceanogr. 55:207–221. doi:10.1590/S1679-87592007000300005. [accessed 2017 Nov 13]. http://www. scielo.br/ scielo.php? script=sci_arttext&pid=S1679-87592007 000300005&lng=en&tlng=en.
- Fieux M, Andrié C, Delecluse P, Ilahude A, Kartavtseff A, Mantisi F, Molcard R, Swallow J. 1994. Measurements within the Pacific-Indian oceans throughflow region. Deep Sea Res. Part I Oceanogr. Res. Pap. 41:1091–1130. doi:10.1016/0967-0637(94)90020-5. [accessed 2017 Nov 12]. https:// sciencedirect.com/science/article/pii/0967063794900205.
- Gallagher MC, Gregory J, Gregory S, McAllen R, O'Riordan R. 2015. The invasive barnacle species, Austrominius modestus: Its status and competition with indigenous barnacles on the Isle of Cumbrae, Scotland. Estuar. Coast. Shelf Sci. 152:134–141. doi:10.1016/J.ECSS.2014.11.014. [accessed 2017 Nov 13]. https://www.sciencedirect.com/science/article/pii/S0272771 414003424.

- Gollasch S. 2002. The Importance of Ship Hull Fouling as a Vector of Species Introductions into the North Sea. Biofouling 18:105–121. doi:10.1080/08927010290011361.
- Gordon AL. 2005. Oceanography of the Indonesian Seas and Their troughflow. Oceanography 18.
- Hagner C, Vezo T. 2006. Guide to ducks and geese. 1st ed. Mechanicsburg, PA: Stackpole Books.
- Hammer Ø, Harper DAT, Ryan PD. 2001. Past: Paleontological Statistics Software Package for Education and Data Analysis. Palaeontol. Electron. 4:9.
- Khasanah RI, Sartimbul A, Herawati EY. 2013. Kelimpahan dan Keanekaragaman Plankton di Perairan Selat Bali (Plankton Abundance and Diversity in the Bali Strait). Ilmu Kelaut. Indones. J. Mar. Sci. 18:193–202. doi:10.14710/IK.IJMS.18.4. 193-202. [accessed 2017 Nov 14]. http://ejournal.undip.ac.id/ index.php/ ijms/article/view/7164.
- Magurran AE. 2004. Measuring biological diversity. Blackwell Pub.
- Martin JW, Davis GE. 2001. An Updated Classification of the Recent Crustacea. Nat. Hist. Museum Los Angeles Cty. Rep.
- Mudzni A, Bengen DG, Setyobudiandi I. 2015. Kepadatan Teritip (Amphibalanus sp.) dan Hubungannya dengan Media Penempelan serta Kondisi Lingkungan Perairan di Pelabuhan Kota Dumai. Oseanologi Dan Limnol. Indones. 41:9–25.
- Otani M, Oumi T, Uwai S, Hanyuda T, Prabowo RE, Yamaguchi T, Kawai H. 2007. Occurrence and diversity of barnacles on international ships visiting Osaka Bay, Japan, and the risk of their introduction. Biofouling 23. doi:10.1080/0892701070131 5089.
- Prabowo RE. 2010. Introduksi Spesies Teritip Asing, Striatobalanus taiwanensis, dari Perairan Taiwan ke Pelabuhan Teluk Bayur Padang. In: Prabowo RE, Ardli ER, Sastranegara MH, Lestari W, Wijayanti G, editors. PROSIDING Seminar Nasional Biologi | Biodiversitas dan Bioteknologi Sumberdaya Akuatik. Purwokerto: Fakultas Biologi Universitas Jenderal Soedirman. p. 76–80.
- Prabowo RE, Ardli ER, Sulistiono, Wijayanti H. 2011. Biodiversitas Teritip Intertidal (Cirripedia: Balanomorpha) di Pantai-Pantai Propinsi Lampung, Bengkulu, dan Sumatra Barat. In: Purwati P, Suharsono S, editors. Prosiding Seminar Nasional I Masyarakat Taksonomi Kelautan Indonesia (Indonesian Society for Marine Taxonomy) MATAKI. Vol. 1. Jakarta, Indonesia: Pusat Penelitian Oseanografi-LIPI. p. 208–218.
- Prabowo RE, Yamaguchi T. 2005. A new mangrove barnacle of the genus Fistulobalanus (Cirripedia: Amphibalaninae) from Sumbawa Island, Indonesia. J. Mar. Biol. Assoc. United Kingdom 85. doi:10.1017/S0025315405011902.
- Reis PA, Salgado MA, Vasconcelos V. 2011. Barnacles as biomonitors of metal contamination in coastal waters. Estuar. Coast. Shelf Sci. 93:269–278. doi:10.1016/j.ecss.2010.12.022.
- Rennema W. 2007. Biogeography, Time and Place: Distributions, Barriers and Islands. Rennema W, editor. Top. Geobiol. 28.
- Setiady D, Gerhanae NY, Usman E. 2003. Jurnal geologi kelautan: media hasil penelitian geologi kelautan. Departemen Energi dan Sumberdaya Mineral, Badan Penelitian dan Pengembangan Energi dan Sumberdaya Mineral, Pusat Penelitian dan Pengembangan Geologi Kelautan. [accessed 2017 Nov 11]. http: //ejournal.mgi.esdm.go.id/index.php/jgk/article/view/189.
- Shahdadi A, Sari A. 2010. Chthamalid barnacles (Cirripedia: Thoracica) of the Persian Gulf and Gulf of Oman, Iran. J. Mar. Biol. Assoc. United Kingdom 91:745–753. doi:10.1017/ s0025315410001803.
- Shahdadi A, Sari A, Naderloo R. 2014. A checklist of the barnacles (Crustacea: Cirripedia: Thoracica) of the Persian Gulf and Gulf of Oman with nine new records. Zootaxa 3784:201–223. doi:10.11646/zootaxa.3784.3.1.
- da Silva ET, Klumpp D, Ridd M. 2009. The barnacle Balanus amphitrite as a bioindicator for Cd: Development and application of a simulation model. Estuar. Coast. Shelf Sci. 82:171–179. doi:10.1016/j.ecss.2008.11.026.
- Southward A, Burton R, Coles S, Dando P, DeFelice R, Hoover J, Parnel P, Yamaguchi T, Newman W. 1998. MARINE ECOLOGY PROGRESS SERIES Invasion of Hawaiian shores by an Atlantic barnacle. Mar. Ecol. Prog. Ser. 165:119–126. [accessed 2017 Nov 13]. http://www.int-res.com/articles/meps/165/ m165p119.pdf.

- Syamsudin F, Chen M, Kaneko A, Adityawarman Y, Zheng H, MutsudaH, Hanifa AD, Zhang C, Auger G, Wells JC, et al. 2017. Profiling measurement of internal tides in Bali Strait by reciprocal sound transmission. Acoust. Sci. Technol. 38:246– 253. doi:10.1250/ast.38.246. [accessed 2017 Nov 14]. https://jstage.jst.go.jp/article/ast/38/5/38_E1644/_article.
- Tillinger D, Gordon AL. 2009. Fifty Years of the Indonesian Throughflow*. J. Clim. 22:6342–6355. doi:10.1175/2009JCLI 2981.1. [accessed 2017 Nov 11]. https://pdfs.semanticscholar. org/1d17/a12ee41b5f2e65b93986242cda495e21ca23.pdf.
- Tsang LM, Achituv Y, Chu KH, Chan BKK. 2012. Zoogeography of Intertidal Communities in the West Indian Ocean as Determined by Ocean Circulation Systems: Patterns from the Tetraclita Barnacles. PLoS One 7:e45120. doi:10.1371/ journal.pone. 0045120.
- Wares JP, Pankey MS, Pitombo F, Daglio LG, Achituv Y. 2009. A "Shallow Phylogeny" of Shallow Barnacles (Chthamalus). PLoS One 4:e5567. doi:10.1371/journal.pone.0005567.

- Webber HH, Thurman H V. 1991. Marine Biology. Second. New York: HarperCollinsPublishers.
- Wijayanti H, Prabowo RE, Ardli ER. 2010. Biodiversitas Teritip Intertidal di Pantai Lampung. In: Prabowo RE, Ardli ER, Sastranegara MH, Lestari W, Wijayanti G, editors. PROSIDING Seminar Nasional Biologi | Biodiversitas dan Bioteknologi Sumberdaya Akuatik. Purwokerto: Fakultas Biologi Universitas Jenderal Soedirman. p. 116–121.
- Yamaguchi T, Prabowo RE, Ohshiro Y, Shimono T, Jones D, Kawai H, Otani M, Oshino A, Inagawa S, Akaya T, et al. 2009. The introduction to Japan of the Titan barnacle, Megabalanus coccopoma (Darwin, 1854) (Cirripedia: Balanomorpha) and the role of shipping in its translocation. Biofouling 25. doi:10.1080/08927010902738048.